



Sheet Number	Sheet Name	
WA 4000	TITLE SHEET	
WA-A000		
WA-A001	LOCALITY PLAN	
WA-A020	3D IMAGES - SHEET 1	
WA-A050	FINISHES SCHEDULE	
WA-A100	SITE LOCATION PLAN	
WA-A101	EXCAVATION/ DEMOLITION PLAN	
WA-A110	AREA PLANS AND SITE COVERAGE	
WA-A200	GROUND FLOOR PLAN	
WA-A201	LEVEL 01 FLOOR PLAN	
WA-A202	ROOF PLAN	
WA-A500	NORTH & EAST ELEVATIONS	
WA-A501	SOUTH & WEST ELEVATIONS	
WA-A502	STREET SCAPE ELEVATION	
WA-A601	BUILDING SECTIONS	
WA-A960	BUILDING HEIGHT AND PARKING PLAN	
WA-A961	EXTERIOR BUILDING SIGN	

FOR PROPOSED OFF SITE WORKS REFER DRAWINGS WA-A-1000 TO WA-A-1000

BLACK MOUNTAIN ROWING CLUB PROPOSED TWO STOREY ROWING FACILITY

Block 11, Section 67, John Cardiff Close ACTION, ACT

PRE-APPLICATION REVISED PRE-APPLICATION ISSUE **RED CENTRE RED CENTRE** Block 11, Section 67, John Cardiff Close ACTION, ACT TITLE SHEET

FOR WORKS APPROVAL FOR INFORMATION

WORKS APPROVAL

04.08.2021 22.07.2021

The information and design concepts contained herein are submitted on the understanding that they remain the property of AMC Architecture Pty Ltd ACN 092 706 128 and are not to be used or copied without their permission.

FOR APPROVAL





Scale: 1:1000

FOR WORKS APPROVAL FOR INFORMATION WORKS APPROVAL

RED CENTRE



04.08.2021 22.07.2021 02.07.2021

RED CENTRE **BLACK MOUNTAIN ROWING CLUB** Block 11, Section 67, John Cardiff Close ACTION, ACT

Drawing LOCALITY PLAN

1 : 1000 @ A1



3D Render View - From Lake
Scale: 1:1



5 3D Render View - Entry
- Scale: 1:1



3 3D Render View - North Facade
Scale: 1:1



2 3D Render View - From Road - Scale: 1:1

The information and design concepts contained herein are submitted on the understanding that they remain the property of AMC Architecture Pty Ltd ACN 092 706 128 and are not to be used or copied without their permission.

NOTE: TREES HAVE BEEN REMOVED IN SOME IMAGES SO FACADE OF BUILDING IS VISIBLE

FOR WORKS APPROVAL	04.08.2021
FOR INFORMATION	22.07.2021
WORKS APPROVAL	09.06.2021
PRE-APPLICATION REVISED	13.04.2021
PRE-APPLICATION ISSUE	26.03.2021
FOR INFOMRATION	23.03.2021
FOR INFORMATION	12.03.2021
FOR INFORMATION	19.02.2021
nents	

RED CENTRE




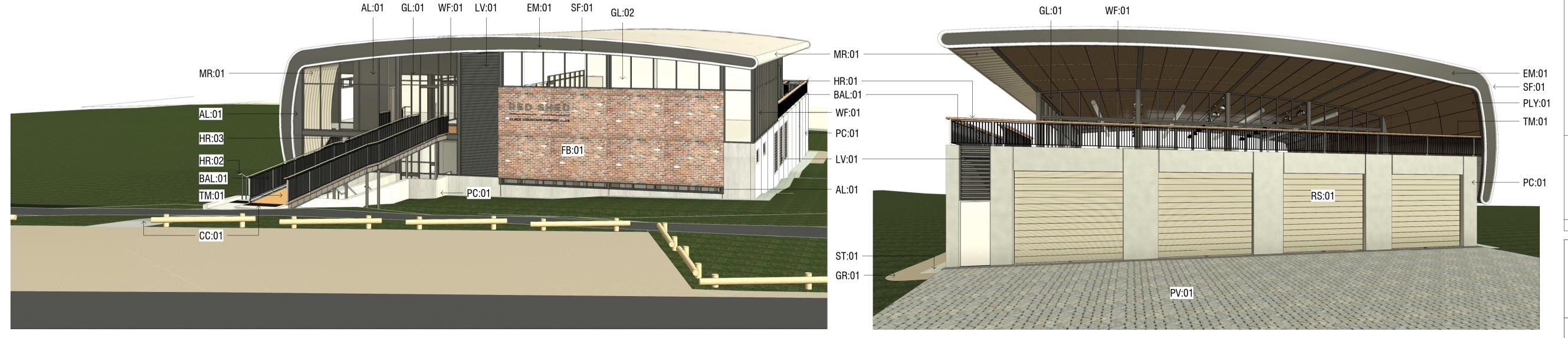
RED CENTRE

BLACK MOUNTAIN ROWING CLUB Block 11, Section 67, John Cardiff Close ACTION, ACT

Drawing
3D IMAGES - SHEET 1

Drawn Checked CP WA-A020





04.08.2021 22.07.2021 13.04.2021 FOR WORKS APPROVAL FOR INFORMATION PRE-APPLICATION REVISED PRE-APPLICATION ISSUE 26.03.2021

The information and design concepts contained herein are submitted on the understanding that they remain the property of AMC Architecture Pty Ltd ACN 092 706 128 and are not to be used or copied without their permission.

NOTE: FINISHES ARE INDICATIVE

RED CENTRE

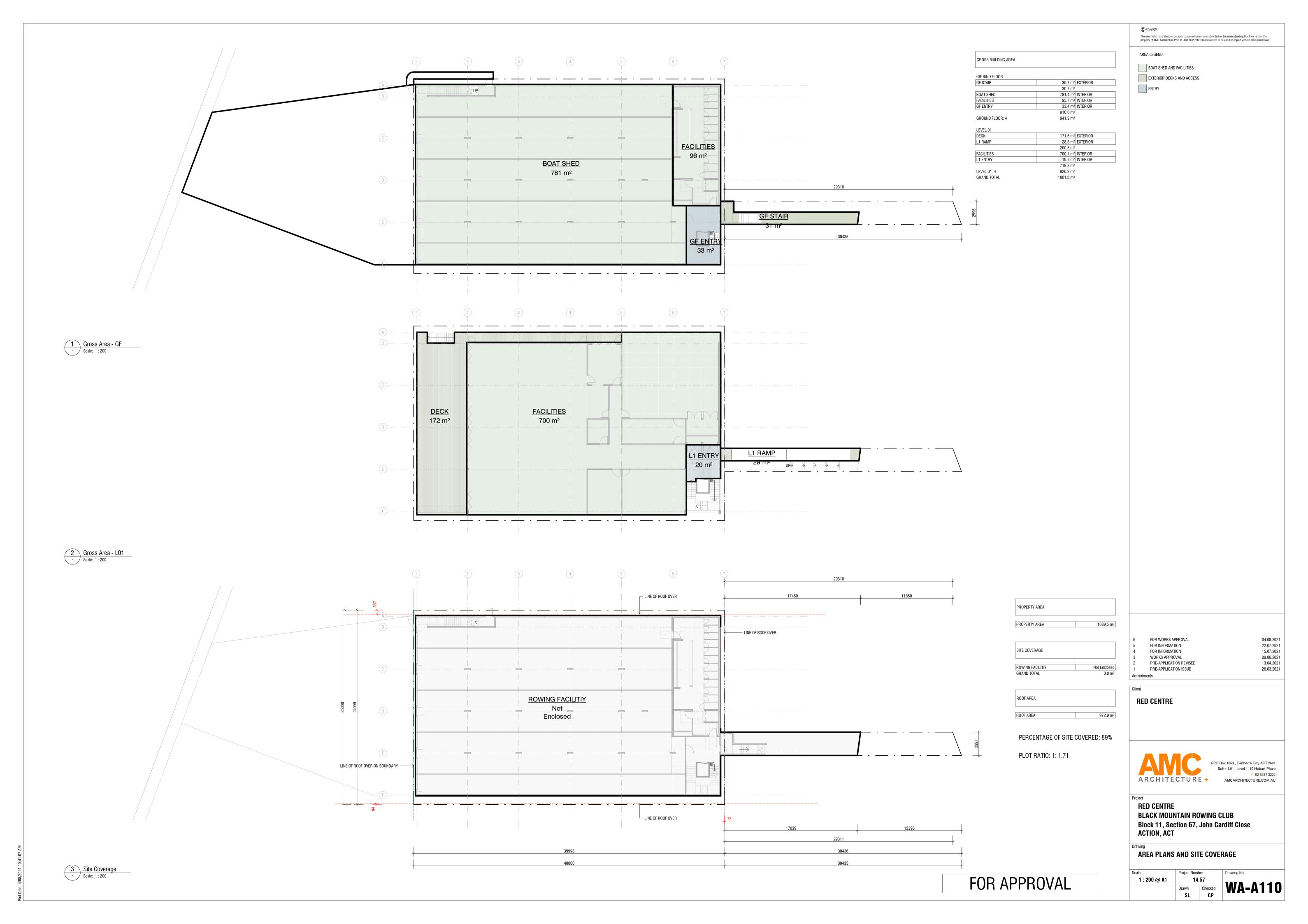
ARCHITECTURE + AMCARCHITECTURE.COM.AU

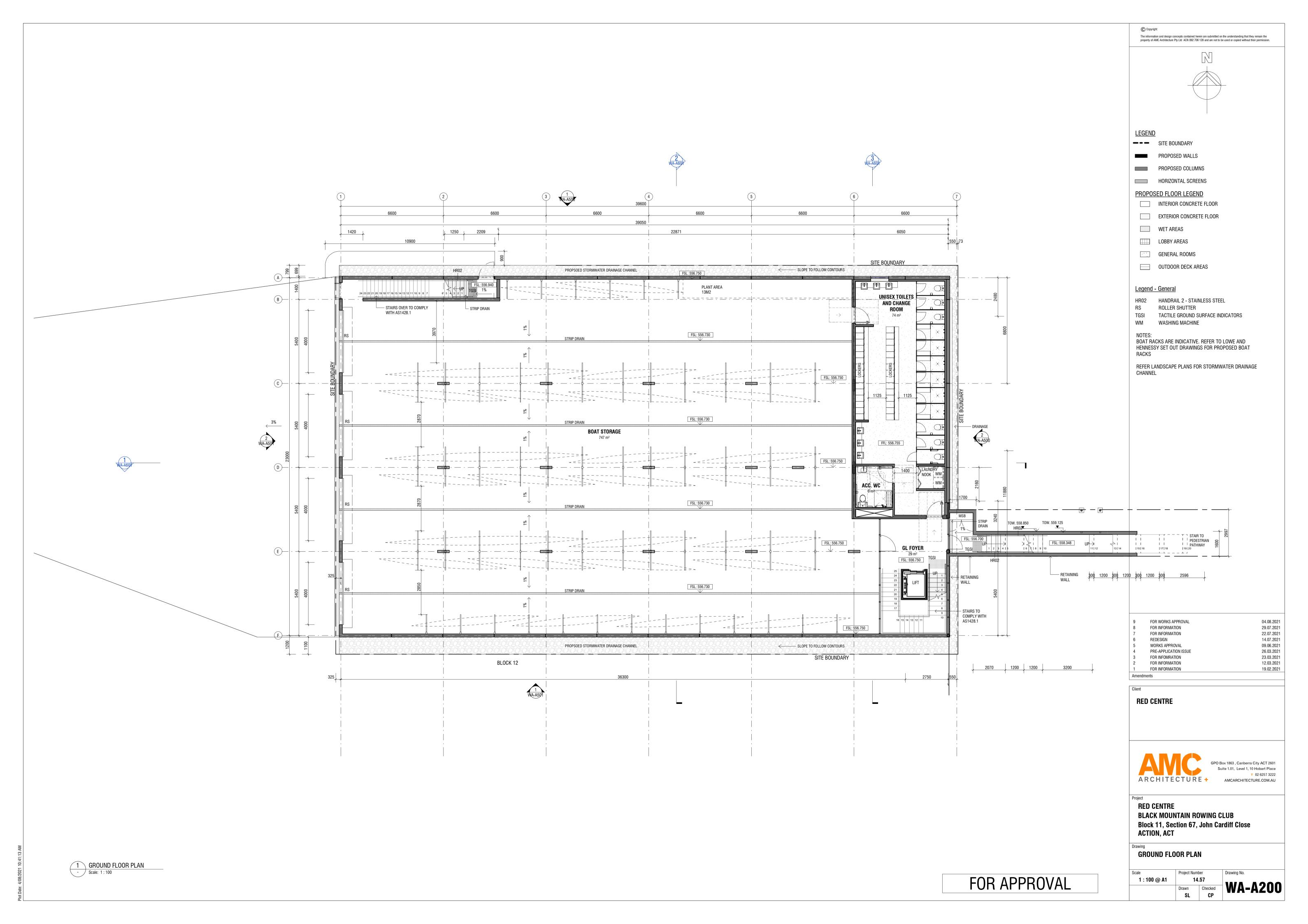
RED CENTRE BLACK MOUNTAIN ROWING CLUB Block 11, Section 67, John Cardiff Close ACTION, ACT

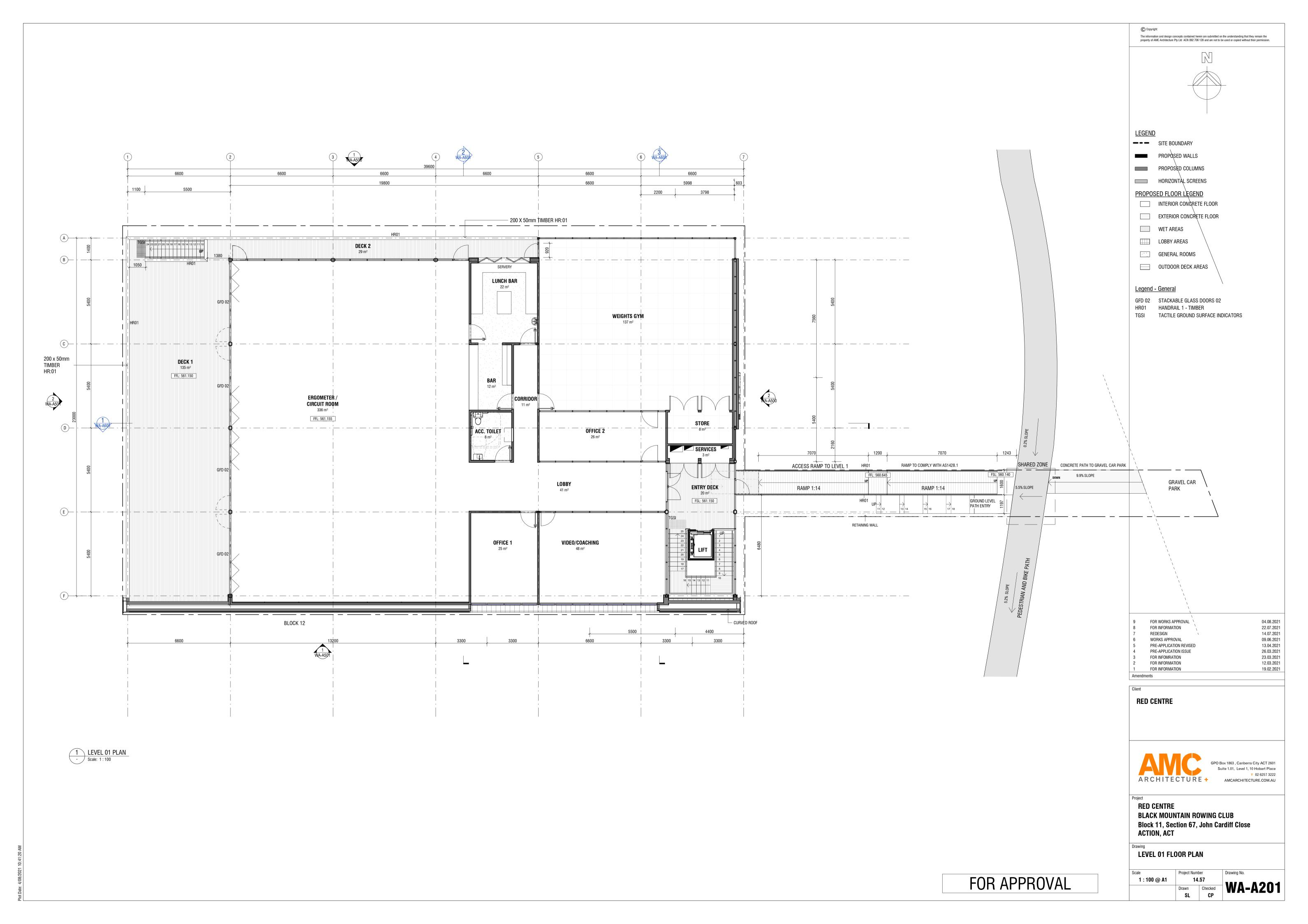
FINISHES SCHEDULE




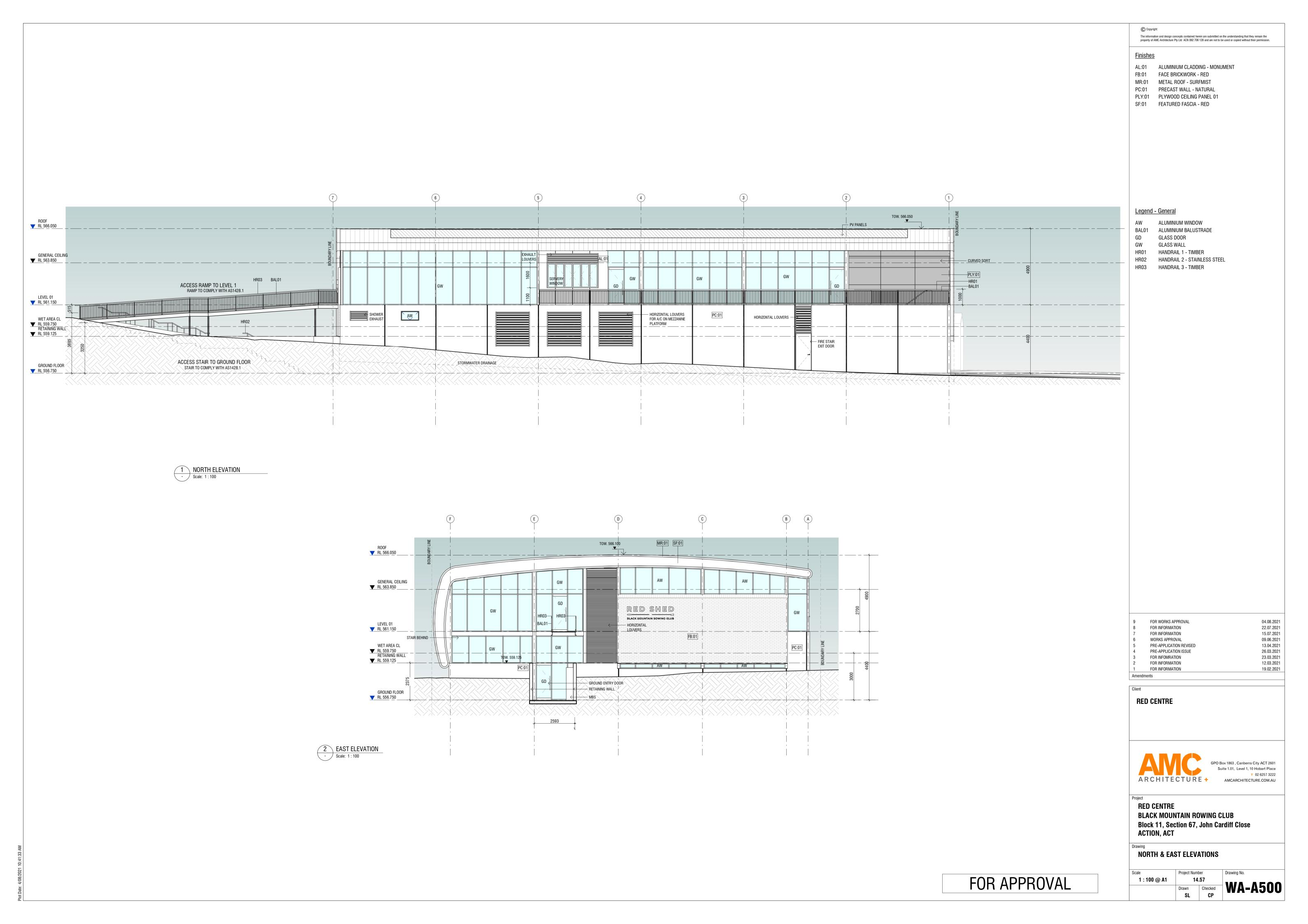

















The information and design concepts contained herein are submitted on the understanding that they remain the property of AMC Architecture Pty Ltd ACN 092 706 128 and are not to be used or copied without their permission.



JOHN CARDIFF CLOSE STREET ELEVATION
- Scale: 1:200



JOHN CARDIFF CLOSE GOOGLE STREET IMAGE

04.08.2021 1 FOR WORKS APPROVAL Amendments

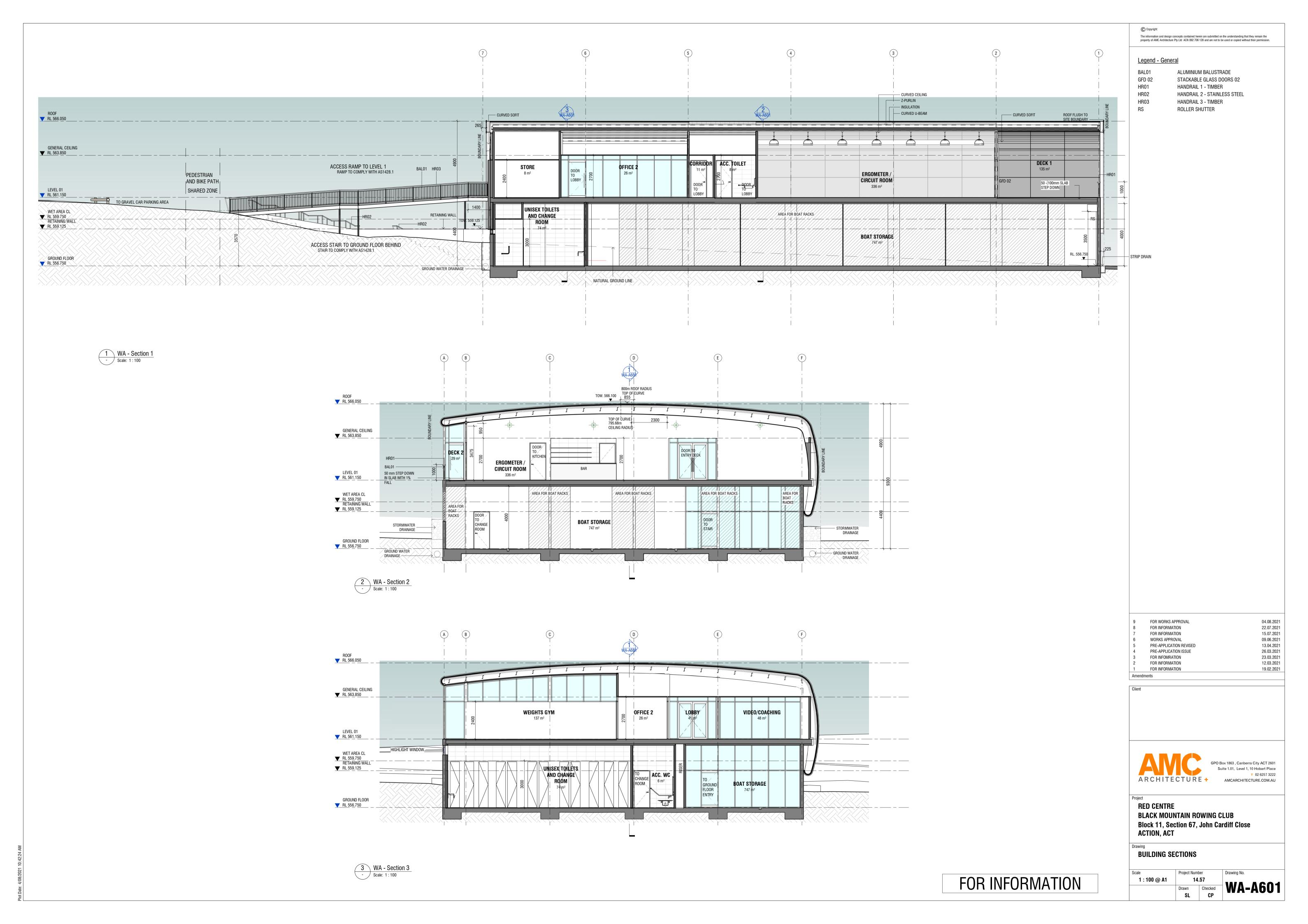
RED CENTRE

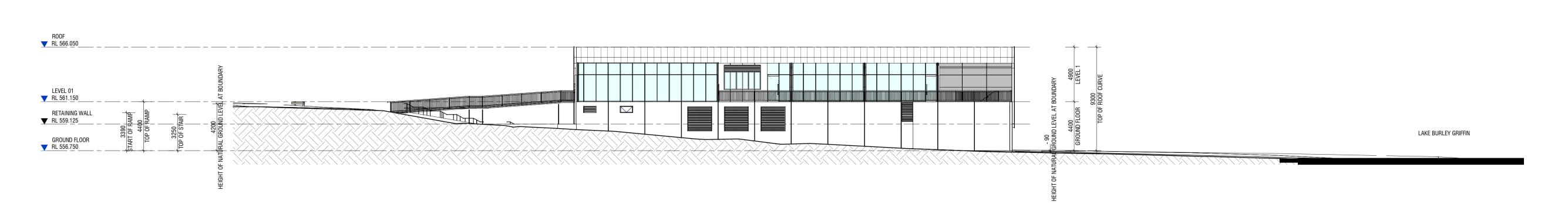
ARCHITECTURE + AMCARCHITECTURE.COM.AU

RED CENTRE BLACK MOUNTAIN ROWING CLUB Block 11, Section 67, John Cardiff Close ACTION, ACT

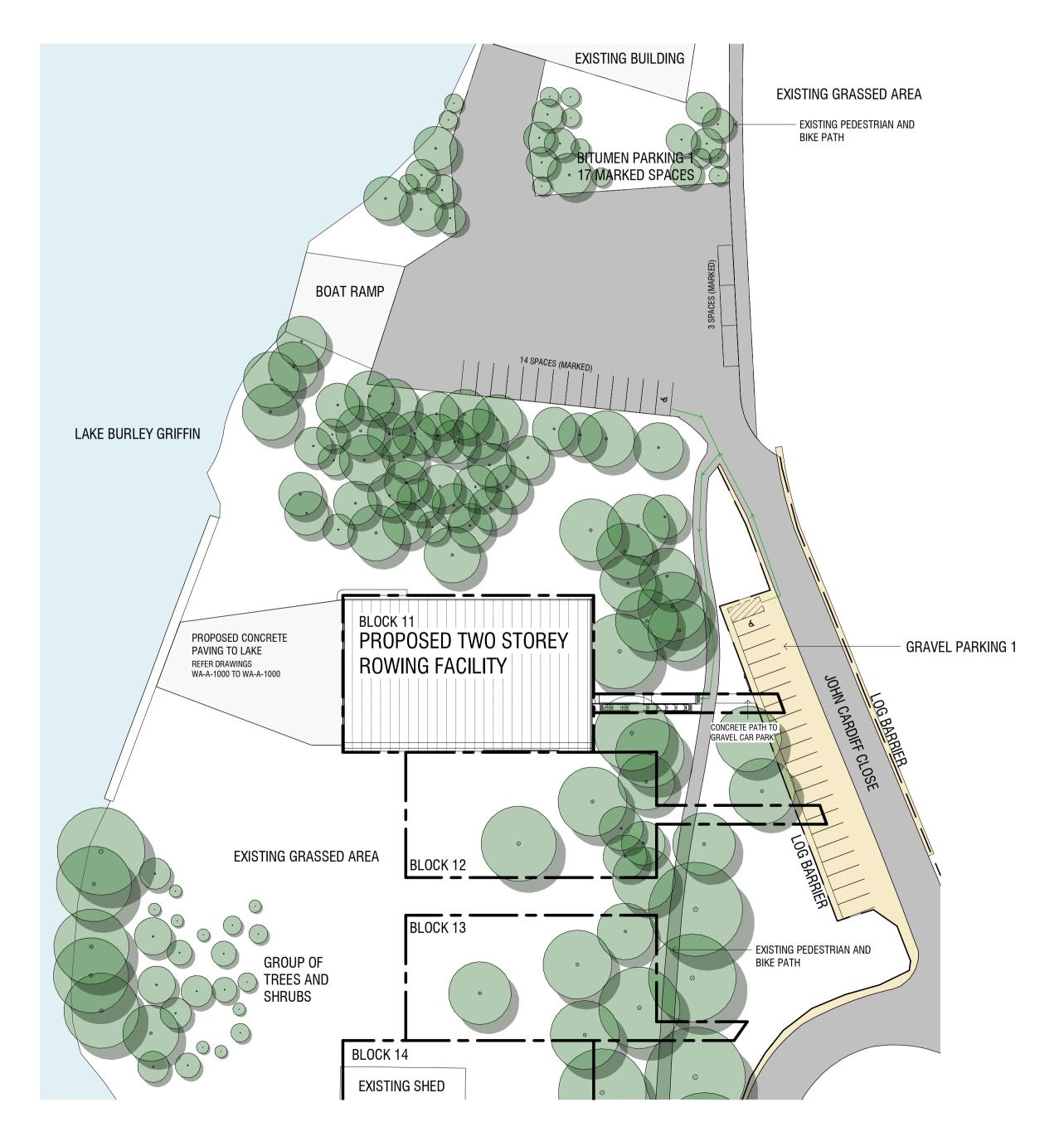
STREET SCAPE ELEVATION

1 : 200 @ A1





2 BUILDING HEIGHT
- Scale: 1:200





Scale: 1:500 1 SITE LOCATION PLAN - PARKING MAP
Scale: 1:1000

FOR APPROVAL

The information and design concepts contained herein are submitted on the understanding that they remain the property of AMC Architecture Pty Ltd ACN 092 706 128 and are not to be used or copied without their permission.

SITE LEGEND - ACCESSIBLE PARKING SITE BOUNDARY

BITUMEN GRAVEL **BODY OF WATER**

---- LOG BARRIER PROPOSED ACCESSIBLE PATH OF TRAVEL

SITE LEGEND - PARKING MAP

SITE LOCATION PARKING AREA

PEDSTRIAN PATH

100M DISTANCE RADIUS

BUILDING HEIGHT

NATURAL GROUND LINE VARIES. REFER A100 SITE LOCATION PLAN AND SURVEY FOR CONTOURS

SITE PARKING

MARKING IN GRAVEL CARPARK

ALL CAR PARKING IS OFF SITE AND IN THE PUBLIC DOMAIN GRAVEL CAR PARKING SPACES ARE INDICATIVE. NO LINE

BITUMEN PARKING CAR SPACES HAVE LINE MARKINGS

ACCESSIBLE CAR PARKS INDICATIVE. NO ACCESSIBLE PARKING INDICATED ON SITE

REFER SURVEY FOR FURTHER SITE INFORMATION

FOR WORKS APPROVAL FOR INFORMATION WORKS APPROVAL PRE-APPLICATION REVISED PRE-APPLICATION ISSUE

RED CENTRE



04.08.2021 22.07.2021 09.06.2021 13.04.2021

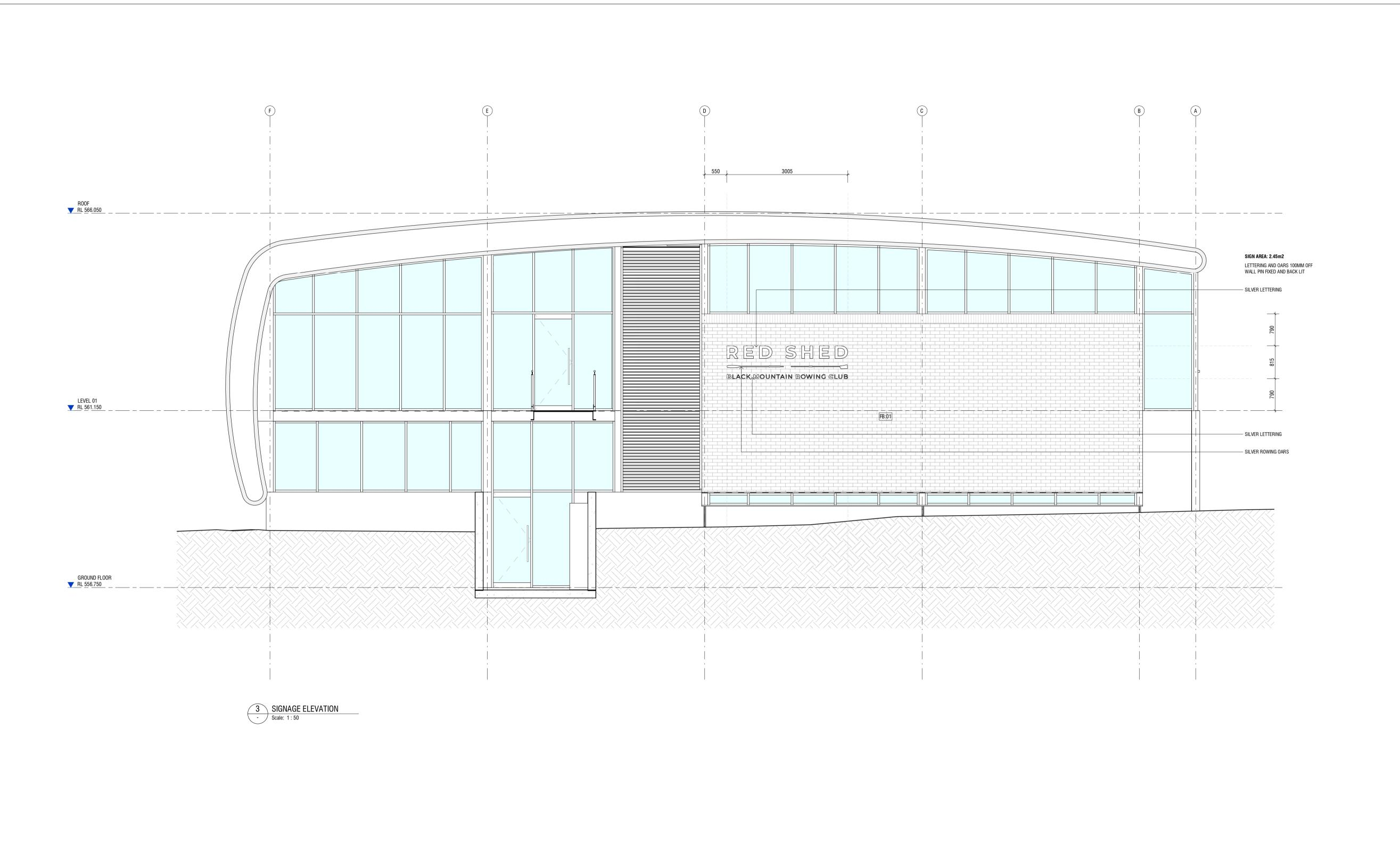
26.03.2021

RED CENTRE BLACK MOUNTAIN ROWING CLUB Block 11, Section 67, John Cardiff Close ACTION, ACT

BUILDING HEIGHT AND PARKING PLAN

As indicated @ A1

Checked CP WA-A960



04.08.2021 22.07.2021 09.06.2021 13.04.2021 26.03.2021 FOR WORKS APPROVAL FOR INFORMATION WORKS APPROVAL
PRE-APPLICATION REVISED PRE-APPLICATION ISSUE Amendments **RED CENTRE**

The information and design concepts contained herein are submitted on the understanding that they remain the property of AMC Architecture Pty Ltd ACN 092 706 128 and are not to be used or copied without their permission.

FOR APPROVAL

Scale Project Number 14.57

Drawn Checked SL CP

Drawn Checked CP

BLACK MOUNTAIN ROWING CLUB

EXTERIOR BUILDING SIGN

Block 11, Section 67, John Cardiff Close ACTION, ACT

ARCHITECTURE + AMCARCHITECTURE.COM.AU

RED CENTRE

